
# REAL WEST ADVENTURE

Reuter Campground/Trailhead Campground has primitive campsites with pit toilets and water available. Trailhead for Carson Draw trail system in the southern Bearlodge Mountains, biking, hiking, horseback, cross country skiing. Also trailhead for ORV or snowmachine trails throughout the Bearlodge Mountains.





**2** Blacktail Creek Trailhead

Trailhead offering access to the northern Bearlodge Mountains. ATV, ORV and snowmachine trails.

#### **3** Warren Peak Lookout Tower

FREE attraction, 6,650 ft. elevation. Active fire lookout for the northern hills, once was the first nuclear powered radar station in the country. Climb the tower for a great view of the area and beautiful sunsets.

A Black Buttes / Fish Canyon Rec Area Trailhead on Canyon Springs Road for hiking, biking, snowshoeing and fat biking in the winter. Non-motorized.

**5** Cook Lake Campground / Cliff Swallow trail Primitive campsites with pit toilets and water available. Cook Lake is stocked with trout. Hiking, biking and kayaking.

**13** Rapid Stop Conoco Gas Station **ORV** Permits



24

#### Devils Tower National Monument

Photo Courtesy of Jessica Randall Photography

Grave site of an early settler / prospector who settled in the Bearlodge Mountains. One of Reuters mine can be seen just further up the trail.

#### **7** Forest Service Office

Information for Bearlodge Mountains including ATV Maps and hunting information.

#### **B** Sundance Pond

**6** Reuters Grave

The pond is stocked with trout. Hiking, kayaking, play area and picnicking.

Sundance Horse Camp Trailhead
Primitive campsites with horse corrals. Trailhead for several different trails into the southern Bearlodge Mountains. Hiking, biking and horseback.

#### **10** Sand Creek Rec Area

Several fishing access areas along Sand Creek, blue ribbon trout stream. Primitive campsites with pit toilets. Hiking, biking and float tubing.

Hunting & fishing licenses, ammo and guns.

### **15** Wyoming Visitor Center

Learn more about Wyoming with local, expert advice from the staff. Maps, brochures and other resources available.

14

#### Vore Buffalo Jump $\left(16\right)$

Natural sinkhole used by Plains Indians as a trap for bison. Premier archaeological site with historical, scientific and educational exhibits.

Crook County Museum & Gallery Come see the history of the Black Hills of Northeastern Wyoming and the newly remodeled Old Stoney building, home of the Crook County Museum.

### **18** Geocache Roundup

Sundance Geocache Roundup is a global high-tech treasure hunt where participants can use a combination of online clues and GPS coordinates to find hidden treasures left by history loving explorers. More information on page 30 or at Crook County Museum.

#### Dugout Gulch Botanical Trail

Hiking, horseback riding, bicycling and cross-county skiing. No motorized vehicles allowed.


Devils Tower National Monument A Native American sacred site. Hiking & climbing.

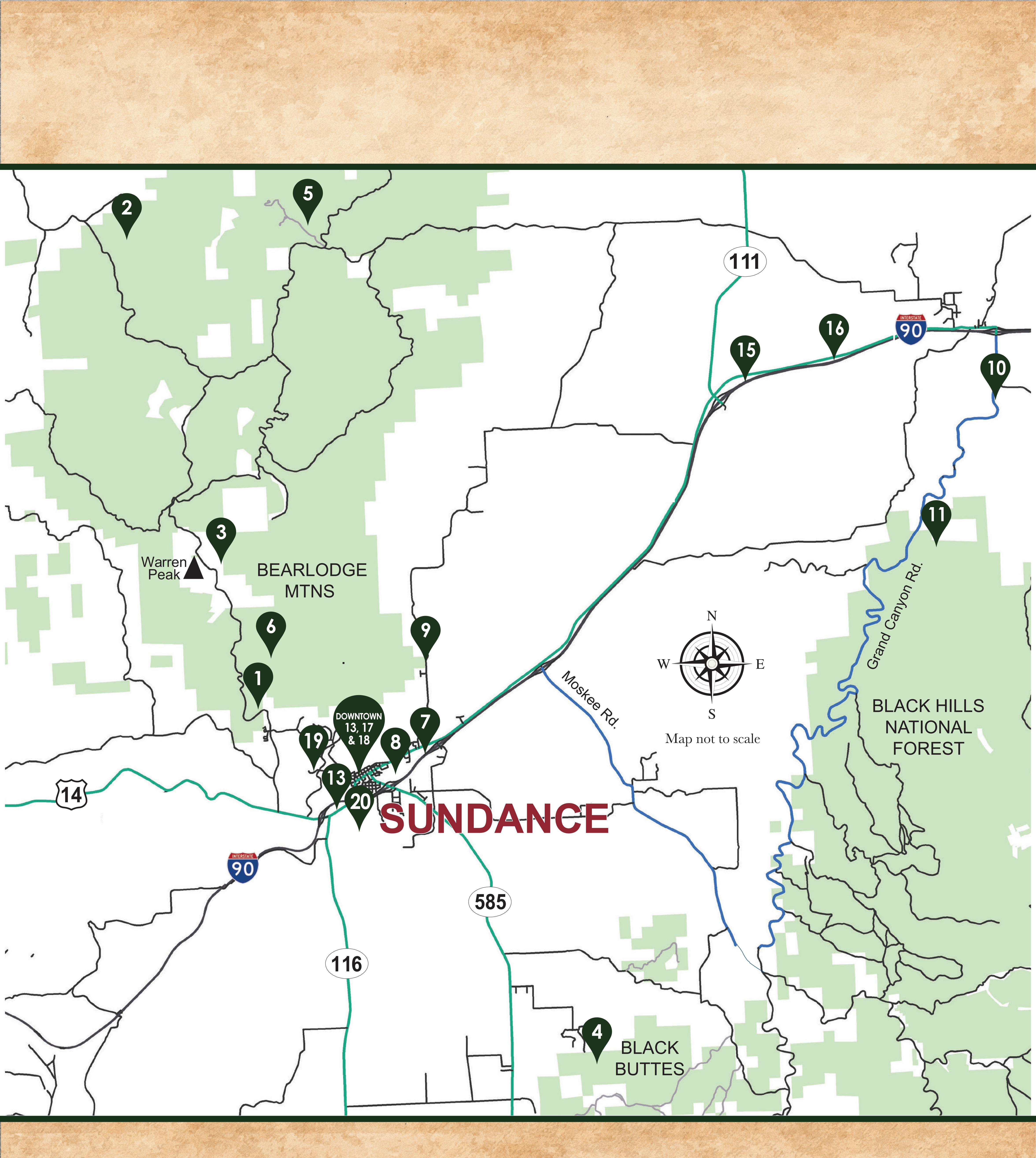
### **19** Seven J Outfitters Scenic Trail Rides

Ride the beautiful Bearlodge Mountains near Sundance, WY. Offering trail rides in July & August, dates vary so please contact to schedule.

## **20** Sundance White Ranch Park

Hike, bike and explore on 100 acre park at the base of Sundance Mountain only 1.25 miles from downtown.





Content Courtesy of Sundance Chamber of Commerce Paid for in part by DevilsTowerCountry.com